



## REGISTER AND APPLY NOW

**KEY DATES** 

### 19 April 2023 (Wednesday), 5pm HKT Submission Deadline

5 May 2023 (Friday) Announcement of shortlisted submission

25 May 2023 (Thursday) Final Presentation & Award Ceremony *in Multi-purpose hall, Zero Carbon Park* 

For Enquires: openBIMGISAwards2023@hkabaeima.org

## ABOUT THE AWARD

To honor best practices in demonstrations and innovations of openBIM and/or openGIS in project delivery, lifecycle asset management and/or research in the built asset industry.

## AWARD CATEGORIES\_

#### openBIM/openGIS Project Category 1.

- Design for Buildings/Infrastructure 1.1
- 1.2 Construction for Buildings/Infrastructure
- 1.3 Handover
- Facilities / Asset Management 1.4

#### openBIM/openGIS Research Category 2.

- Professional 2.1
- 2.2 Student
- 3. openBIM/openGIS Technology Category

## JUDGING PANEL MEMBERS



Ar. Ada Fung





Mr. Aidan Mercer Prof. Calvin Kam



Ar. David Fung



Ir Francis Leung



Dr. Jianfeng Li Sr Michael Wong



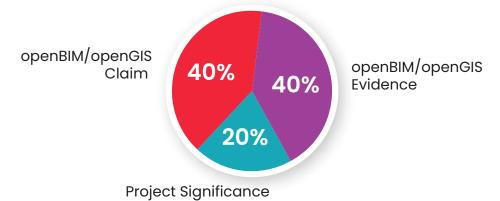
Mr. Wei Lai



## JUDGING CRITERIA

- Entries are judged on **how effectively**, or how innovatively, they have used openBIM and/or openGIS to overcome interoperability challenges.
- Similar to the buildingSMART International Award application packages.

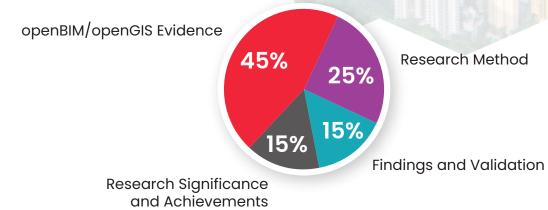
### openBIM/openGIS Project Category



and Achievements

Criteria	Description
openBIM/openGIS Claim	<ul> <li>Good practices and strong achievements of openBIM/openGIS applications (e.g. used bSDD)</li> <li>Any regional or open standards used</li> <li>Benefits of openBIM/openGIS demonstrated</li> <li>Innovation using openBIM/openGIS</li> <li>Potential further improvement of openBIM/openGIS</li> </ul>
openBIM/openGIS Evidence	<ul> <li>Software used</li> <li>Software ecosystem map with openBIM/openGIS</li> <li>Process map based on openBIM/openGIS</li> <li>openBIM/openGIS data metrics</li> <li>Lessons learned</li> </ul>
Project Significance and Achievements	<ul> <li>Clear project objectives and description</li> <li>Clear information requirements</li> <li>Differences from current practice</li> <li>Special achievement and key performance indicators (KPIs) achieved</li> </ul>

## openBIM/openGISResearch Category

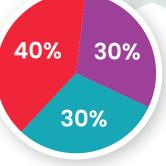


Criteria	Description
openBIM/openGIS Evidence	<ul> <li>Software used</li> <li>Software ecosystem map with openBIM/openGIS</li> <li>Process map based on openBIM/openGIS</li> <li>openBIM/openGIS data metrics</li> <li>Lessons learned</li> </ul>
Research Method	<ul> <li>Good practices of openBIM/openGIS applications</li> <li>Effective integration of information using openBIM/openGIS (across applications, organizations and lifecycle stages)</li> <li>Applicability and suitability of the openBIM/openGIS approaches</li> </ul>
Findings and Validation	<ul> <li>Innovative findings</li> <li>Solid validation with sound approaches</li> </ul>
Research Significance and Achievements	<ul> <li>Clear and strong problem statement</li> <li>Differences from previous efforts and current practices</li> <li>Strong academic and/or industry contributions</li> <li>Special achievement and key performance indicators (KPIs) achieved</li> </ul>



## openBIM/openGIS Technology Category

openBIM/openGIS Evidence



**Technology Solution** 

Technological Significance and Achievements

Criteria	Description	
openBIM/openGIS Evidence	<ul> <li>Software used</li> <li>Software ecosystem map with openBIM/openGIS</li> <li>Process map based on openBIM/openGIS</li> <li>openBIM/openGIS data metrics</li> <li>Lessons learned</li> </ul>	
Technology Solution	<ul> <li>Good practices of openBIM/openGIS applications</li> <li>Example use of the solution</li> <li>Effective integration of information using openBIM/openGIS</li> <li>Applicability and suitability of the openBIM/openGIS approaches</li> <li>Next steps and future developments/applications of the solution</li> </ul>	
Technological Significance and Achievements	<ul> <li>Clear and strong problem statement</li> <li>Differences from your tool and current tool on the market</li> <li>Strong practical use and added value, for end-user and for long term of openBIM/openGIS use</li> <li>Demonstration with examples, testimonials, and pilot testing</li> <li>Accessibility of the solution</li> <li>Special achievement and key performance indicators (KPIs) achieved</li> </ul>	



### **Award and Prize**

Grand Award	Certificate and PCert Foundation Programme x 2 OR buildingSMART International Standards Summit 2023 Virtual Tickets x 20 <b>(up to HK\$20,000)</b>
Merit	Certificate and buildingSMART International Standards Summit 2023 Virtual Tickets x 8 <b>(up to HK\$8,000)</b>
Honorable Mention	Certificate

### **Application Fee**

openBIM/openGIS Project Category and openBIM/openGIS Technology Category	HKD 2,000/submission
openBIM/openGIS Research Category	Free

The application fee is **non-refundable** once submitted.

### Eligibility

- 1. Applied project/research/technology must be within the **territorial limits** of **Hong Kong**.
- 2. Eligible projects should be active projects in the stages of corresponding sub-category between **1 January 2022** and **30 April 2023** inclusive.
- 3. Shortlisted submission's applicants are **required to attend the final presentation**. Finalist qualification will be seized if applicants are NOT able to join the final presentation.
- 4. Applicants can choose to submit their applications for **any of the categories**, subject to final approval by Organizer.
- 5. The **Organizer** reserves the ultimate right to make final and binding decisions on the eligibility of all applications.
- 6. The decision of the **Judging Panel** shall be final for the award assignments.



#### **Application Procedure**

- Fill in and submit the online application
- Late submissions will NOT be considered
- Each submission shall contain:
  - Online registration form
  - Attachments of additional materials:
    - Maximum of ten (10) images should be uploaded with your entry that best represent the submission
    - Video content should be no more than 10 minutes in total
    - Formats accepted are as follows:. pdf,. ppt/pptx,. jpg/jpeg,. png,. mp3,. mp4
    - Links and externally hosted videos are allowed as attachments

### **Supporting Organisations**

